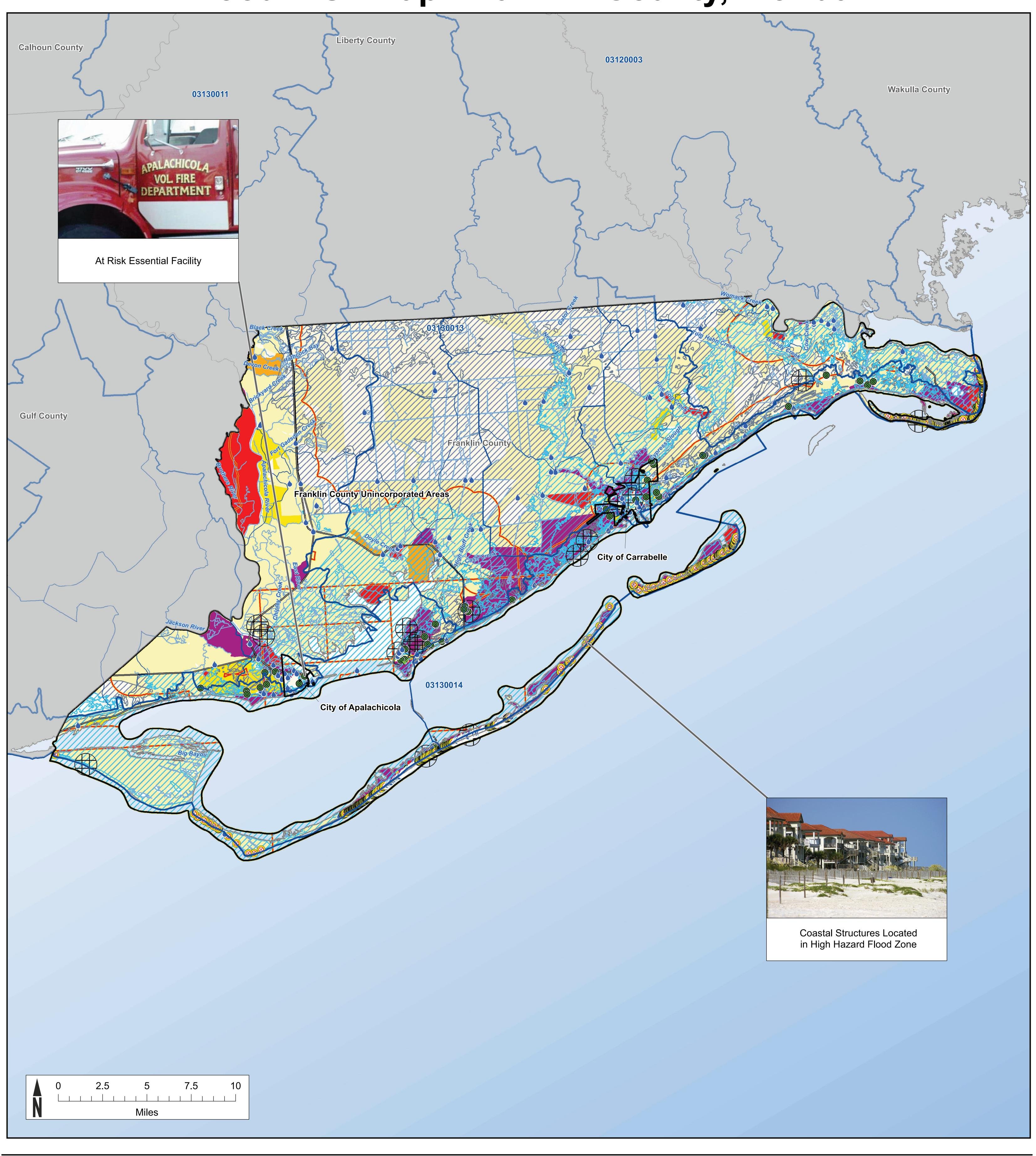
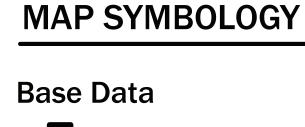
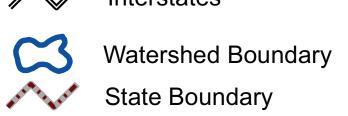
Flood Risk Map: Franklin County, Florida

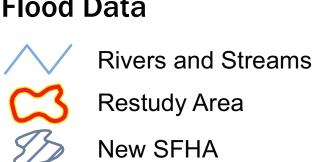










Flood Data

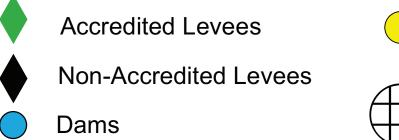


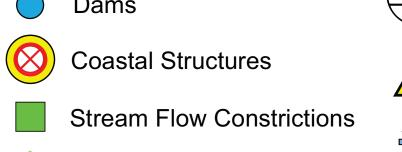


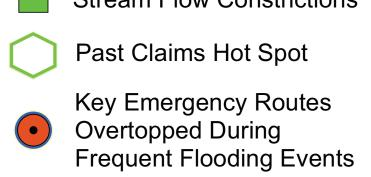
Flood Risk



Areas of Mitigation Interest

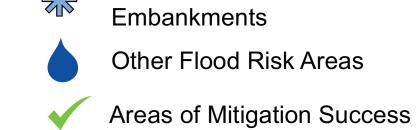






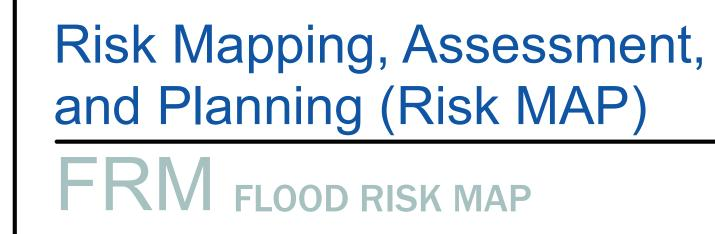
At-Risk Essential Facilities

Individual Assistance (IA) & Public Assistance (PA) Data Significant Land Use Changes (within the past 5 years and looking forward 5 years) Areas of Significant Riverine or Coastal Erosion Non-Levee



★ Other

WATERSHED LOCATOR **Project Area** Gulf of Mexico



Franklin County, Florida



For more information of data used for this non-regulatory map, please consult the USA Flood Risk Database and Flood Risk Report.

RELEASE DATE 1/24/2014